State of California — The Resources Agency DEPARTMENT OF PARKS AND RECREATION		Primary # HRI #		
PRIMARY RECORD				
	Other Listings Review Code	Reviewer	Date	_ Historic Rating: 2
Page 1 of 1		*Resource	Name or #: 3	16 Kidder Avenue
<ul> <li>P1. Other Identifier: South Grass Valley/API</li> <li>*P2. Location: □ Not for Publication ■ U</li> <li>*b. USGS 7.5' Quad: Grass Valley, CA</li> <li>c. Address: 316 Kidder Avenue</li> <li>d. UTM: (Give more than one for large and/or</li> <li>e. Other Locational Data: The subject pros</li> <li>*P3a. Description:</li> </ul>	Inrestricted Dat City: Grass V r linear resources) N/	'A Z	; cone: N/A	
The property consists of a single-story, Late side-gable orientation on the parcel, gable ro and 2 over 2 light wood-sash windows. The	of, full front porch	supported by turned per	iod Victorian	
<ul> <li>*P3b. Resource Attributes: HP-2, single-fami *P4. Resources Present: ⊠ Building □ S</li> <li>P5. Photograph or Drawing (Photograph structures, and objects.)</li> </ul>	Structure D Objec	<ul> <li>P5b. Description residence.</li> <li>*P6. Date Construction of the co</li></ul>	on of Photo: structed/Age ey City Records Valley, CA. d Address: F , CA 95945. by: Dana E. source Associat	hent of District View looking east at the and Sources: Historic Historical Files; Sanborn Fire Kathy Kernitzki, 316 Kidder Supernowicz, Architectural es, 2001 Sheffield Drive, El
		*P10. Type of Su Describe: Historica Townsite. *P11. Report Ci	rded: June 20, 2 rvey: ■ Archited l Resources In itation: City	

Resources Inventory, Grass Valley, Nevada County, California. Prepared for the City of Grass Valley, 125 East Main Street, Grass Valley, CA 95945. Prepared by Historic Resource Associates, 2001 Sheffield Drive, El Dorado Hills, CA 95762.

State of California — The Resources Agency DEPARTMENT OF PARKS AND RECREATION <b>PRIMARY RECORD</b>	Primary # HRI # Trinomial NRHP Status Code		
Other Listings Review Code	Reviewer Date Historic Rating: 2		
Page 1 of 1	*Resource Name or #: 317 Washington Street		
The property consists of a single-story, wood-frame, Late-Vic residence include a moderately sloping gable roof clad with as with brackets, and filled railing clad with horizontal shiplap residence, and 1 over 1 light wood-sash windows in singles and ground cover, shrubs, and walkways.	phalt shingles, a full-front porch with replaced porch columns wood boards, shiplap horizontal siding over the reset of the		
<ul> <li>*P3b. Resource Attributes: HP-2 single family property.</li> <li>*P4. Resources Present: ⊠ Building □ Structure □ Object</li> </ul>			
P5. Photograph or Drawing (Photograph required for buildings structures, and objects.)	<ul> <li><sup>5</sup>, P5b. Description of Photo: View looking east at the residence.</li> <li>*P6. Date Constructed/Age and Sources: ■ Historic Circa 1900. City of Grass Valley Historical Files; Sanborn Fire Insurance Maps, Grass Valley, CA.</li> <li>*P7. Owner and Address: Carol Levow, 317 Washington Street, Grass Valley, CA 95945.</li> <li>*P8. Recorded by: Dana E. Supernowicz, Architectural Historian, Historic Resource Associates, 2001 Sheffield Drive, El Dorado Hills, CA 95762.</li> <li>*P9. Date Recorded: June 20, 2009</li> <li>*P10. Type of Survey: ■ Architectural Describe: Historical Resources Inventory, Grass Valley 1872 Townsite.</li> <li>*P11. Report Citation: City of Grass Valley Historical Resources Inventory, Grass Valley, 125 East Main Street, Grass Valley, CA 95945. Prepared for the City of Grass Valley, 125 East Main Street, Grass Valley, CA 95945. Prepared by Historic Resource Associates, 2001 Sheffield Drive, El Dorado Hills, CA 95762.</li> </ul>		

State of California — The Resources Agency DEPARTMENT OF PARKS AND RECREATION <b>PRIMARY RECORD</b>		Primary # HRI # Trinomial NRHP Status Code				
		Other Listings Review Code	Reviewer	· [	Date	Historic Rating: 2
Page 1 of 1   *Resource Name or #: 318 Buena Vista				318 Buena Vista Street		
P1.	Other Identifier: South Grass Valley/A	.PN 08-510-27				
*P2.	Location:  Not for Publication	Unrestricted	*a.	County: Nevada	ı	
		-				
*b.	USGS 7.5' Quad: Grass Valley, CA	Di	ate: revised 19	973		
*b. c.	<b>USGS 7.5' Quad:</b> Grass Valley, CA <b>Address:</b> 318 Buena Vista Street					
-		City: Grass	Valley	<b>Zip:</b> 95945	e: N/A	
c.	Address: 318 Buena Vista Street	<b>City:</b> Grass /or linear resources)	Valley N/A	Zip: 95945 Zone	e: N/A	
c. d.	Address: 318 Buena Vista Street UTM: (Give more than one for large and	<b>City:</b> Grass /or linear resources)	Valley N/A	Zip: 95945 Zone	e: N/A	

The property consists of a single-story, wood-frame Craftsman style residence. Character defining features of the home include its moderately pitched two front gable roofs clad with asphalt shingles, exposed rafters, 9 light window in porch gable, decorative leaded 1-over-1 light and large multi-light picture window in façade, horizontal wood shiplap siding, 1-over-1 light wood-sash windows, partial width concrete front porch with iron balustrade and three square porch roof supports, concrete staircase with identical iron posts, and a wooden front entry door. A detached garage is situated at the rear of the residence. Yard is characterized by a front lawn, mature tree, shrubs, and cement paths.

# **\*P3b. Resource Attributes:** HP-2, single-family property.

**\*P4.** Resources Present: ⊠ Building □ Structure □ Object □ Site

P5. Photograph or Drawing (Photograph required for buildings, structures, and objects.)



**P5b. Description of Photo:** View looking south at the residence from Buena Vista Street.

I Element of District

**\*P6.** Date Constructed/Age and Sources: ■ Historic Circa 1930s. City of Grass Valley Historical Files; Sanborn Fire Insurance Maps, Grass Valley, CA.

**\*P7. Owner and Address:** Jerald W. and Leslie A. Leitherer, 318 Buena Vista Street, Grass Valley, CA 95945.

**\*P8. Recorded by:** Dana E. Supernowicz, Architectural Historian, Historic Resource Associates, 2001 Sheffield Drive, El Dorado Hills, CA 95762.

\*P9. Date Recorded: April 28, 2009

□ District

\*P10. Type of Survey: ■ Architectural

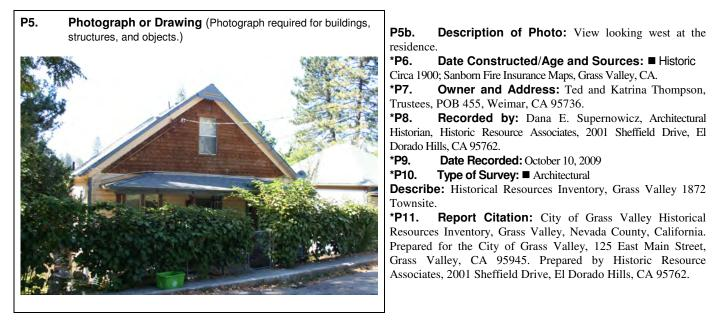
**Describe:** Historical Resources Inventory, Grass Valley 1872 Townsite.

**\*P11. Report Citation:** City of Grass Valley Historical Resources Inventory, Grass Valley, Nevada County, California. Prepared for the City of Grass Valley, 125 East Main Street, Grass Valley, CA 95945. Prepared by Historic Resource Associates, 2001 Sheffield Drive, El Dorado Hills, CA 95762.

State of California — The Resources Agency DEPARTMENT OF PARKS AND RECREATION <b>PRIMARY RECORD</b>		Primary # HRI # Trinomial				
			NRHP Sta	atus Code		
		Other Listings				
		Review Code	Reviewe	r	Date	Historic Rating: 2
Page 1	of 1			*Resource	Name or #:	318 Marshall Street
P1.	Other Identifier: South Grass Valley/A	APN 08-510-02				
*P2.	<b>Location:</b> D Not for Publication		*a.	County: Ne	evada	
*b.	USGS 7.5' Quad: Grass Valley, CA	Г	Jate: revised 1	.973		
с.	Address: 318 Marshall Street	City: Grass	3 Valley	<b>Zip:</b> 9594	45	
d.	UTM: (Give more than one for large and	J/or linear resources)	N/A	:	Zone: N/A	
е.	Other Locational Data: The subject p	property is located or	the west side	of Marshall St	reet.	
*P3a.	Description:					
	property consists of a single-story, v		-			•

The property consists of a single-story, wood-frame, front-gable residence that fronts Marshall Street. Character defining features of the home include a narrow, horizontal massing, a moderately sloping gable roof, a hipped roof front porch with replacement columns, contemporary style shingles in the gable end, a replaced attic window, and sash windows on the main floor with a angled and paneled door surround. The exterior of the house, at least the front, is horizontal wood shiplap siding. The front yard is landscaped with a large mature tree and vines covering a modern chain link fence.

\*P3b. Resource Attributes: HP-2, single-family property.
 \*P4. Resources Present: ⊠ Building □ Structure □ Object □ Site □ District ⊠ Element of District



State of California — The Resources Agency DEPARTMENT OF PARKS AND RECREATION <b>PRIMARY RECORD</b>		Primary # HRI # Trinomial NRHP Status Code				
		Other Listings Review Code	Reviewe	r	Date	Historic Rating: 2
Page 1	<b>of</b> 1		*Reso	ource Name or	<b>#:</b> 318 Mil	l Street
P1.	Other Identifier: West Grass Valley/AI	PN 08-405-06				
*P2.	Location:  Not for Publication		*a.	County: Neva	ıda	
*b.	USGS 7.5' Quad: Grass Valley, CA	D	ate: revised 1			
c.	Address: 318 Mill Street	City: Grass	Valley	<b>Zip:</b> 95945		
d.	UTM: (Give more than one for large and	or linear resources)	N/A	Zo	ne: N/A	
е.	Other Locational Data: The subject pr	operty is located on	the west side	of Mill Street.		
*P3a.	Description:					
	property consists of a modest single-st lence include a moderately sloping ga	•		•		U

residence include a moderately sloping gable roof clad with asphalt shingles, a full front hipped roof porch also clad with asphalt shingles supported by replace square wood columns, railing, and balustrades that continue down a short staircase terminating in the front yard, a pair of older replaced 1 over 1 wood-sash windows on either side of the main entry door which is wood paneled with a top light or transom window. The exterior of the house is clad with horizontal shiplap siding. The front yard is landscaped with a large tree, shrubs, planting bed, and white picket fence. In 1872 the parcel was owned by James Taylor (City of Grass Valley Historical Files).

# **\*P3b. Resource Attributes:** HP-2, single-family property.

\*P4. Resources Present: I Building I Structure I Object I Site I District I Element of District



**P5b. Description of Photo:** View looking west at the residence.

**\*P6.** Date Constructed/Age and Sources: ■ Historic Circa 1880; City of Grass Valley Historical Files; Sanborn Fire Insurance Maps, Grass Valley, CA.

**\*P7. Owner and Address:** Kim S. Ashley, 318 Mill Street, Grass Valley, CA 95945.

**\*P8. Recorded by:** Dana E. Supernowicz, Architectural Historian, Historic Resource Associates, 2001 Sheffield Drive, El Dorado Hills, CA 95762.

**\*P9. Date Recorded:** June 20, 2009

\*P10. Type of Survey: ■ Architectural

**Describe:** Historical Resources Inventory, Grass Valley 1872 Townsite.

**\*P11. Report Citation:** City of Grass Valley Historical Resources Inventory, Grass Valley, Nevada County, California. Prepared for the City of Grass Valley, 125 East Main Street, Grass Valley, CA 95945. Prepared by Historic Resource Associates, 2001 Sheffield Drive, El Dorado Hills, CA 95762.

DEPAR	f California — The Resources Age TMENT OF PARKS AND RECREAT IARY RECORD	-	HRI # Trinomial			
		Other Listings Review Code	Reviewe	r	_ Date	_ Historic Rating: 1
Page 1	of 2			*Resource	e Name or #: 3	18 Neal Street
P1.	Other Identifier: West Grass Valley/	APN 08-370-01/Coleman	n House/Her	itage Home N	lo. 21	
*P2.	Location: I Not for Publication	Unrestricted	*a.	County: No	evada	
*b.	USGS 7.5' Quad: Grass Valley, CA	Dat	te: revised 1	973		
с.	Address: 318 Neal Street	City: Grass Valley	Zip: 9	95945		
d.	UTM: (Give more than one for large a				Zone: N/A	
е.	Other Locational Data: The subject	property is located on th	ne northeast	corner of S. So	chool Street and	Neal Street.
*P3a.	Description:					

The property consists of a 2-story, wood-frame, classic Gold Rush vernacular style residence. Character defining features of the home include its symmetrical cross-gable design, moderately sloping roof clad with asphalt shingles, rooftop brick chimney, somewhat exaggerated eaves, arched top window surround on the second-floor front facing gable atop a 8 light wood-sash window, full wrap-around porch with period turned wood columns and arched braces under each column, along with turned Victorian balustrades that continue down the wide front steps to the formally landscaped front yard. The rear of the house includes an two gable extensions, the far rear likely added later along with a shed roof addition facing S. School Street. The foundation skirt is covered with period wood lath. The formal period front entry door features a 3 light sidelights, and three top lights. A period Victorian iron fence surrounds the property on two sides, and maple trees, front lawns, period urns, and a Fiske style Victorian fountain fill out the formal landscaping. The house is sided with wooden clapboards. The home was built in 1867 for Edward Coleman and is pictured in the 1880 Thompson & West, pub. *History of Nevada County* book. Edward Coleman was born in England in 1830. Edward immigrated with his brother to Canada, then New York in 1852, and finally settled in Grass Valley in 1860. The brothers organized the famous Idaho Quartz Mining Company in 1867, and later changed the name to the Idaho-Maryland Mine. Edward Coleman's San Francisco house is a registered city landmark.

Dictrict

IV Element of District

# \*P3b. Resource Attributes: HP-2, single-family property.

	□ Site □ District ≥ Element of District
<text></text>	<ul> <li>P5b. Description of Photo: View looking north at the residence.</li> <li>*P6. Date Constructed/Age and Sources: ■ Historia 1867; Sanborn Fire Insurance Maps, Grass Valley, CA; Heritag Homes of Grass Valley 2008, p. 13.</li> <li>*P7. Owner and Address: Reynold III and Kathleer Johnson, Trustees, 130 E. Main Street, Grass Valley, CA 95945.</li> <li>*P8. Recorded by: Dana E. Supernowicz, Architectura Historian, Historic Resource Associates, 2001 Sheffield Drive, E Dorado Hills, CA 95762.</li> <li>*P9. Date Recorded: October 10, 2009</li> <li>*P10. Type of Survey: ■ Architectural Describe: Historical Resources Inventory, Grass Valley Historica Resources Inventory, Grass Valley Historica Resources Inventory, Grass Valley, 125 East Main Street Grass Valley, CA 95945. Prepared by Historic Resource Associates, 2001 Sheffield Drive, E Dorado Hills, CA 95945. Prepared by Historic Resource Associates, 2011 Sheffield Drive, E Dorado Hills, CA 95945. Prepared by Historic Resource Associates, 2011 Sheffield Drive, E Dorado Hills, CA 95945. Prepared by Historic Resource Associates, 2001 Sheffield Drive, E Dorado Hills, CA 95945. Prepared by Historic Resource Associates, 2001 Sheffield Drive, El Dorado Hills, CA 95762.</li> </ul>

State of California — The Resources Agend DEPARTMENT OF PARKS AND RECREATION PRIMARY RECORD	-	Primary # HRI # Trinomial NRHP Status Code		
	Other Listings Review Code	Reviewer	Date	Historic Rating: 1

**Page** 2 of 2

\*Resource Name or #: 318 Neal Street



View looking east at the Coleman House from across Neal Street.




View of the Coleman House looking northwest.

State of California — The Resources Agency DEPARTMENT OF PARKS AND RECREATION <b>PRIMARY RECORD</b>		Primary # HRI # Trinomial NRHP Status Code				
		Other Listings Review Code	Reviewei	r	Date	Historic Rating: 2
Page 1	<b>of</b> 1		*Resou	rce Name or a	<b>#:</b> 318 Pleasa	ant Street
P1.	Other Identifier: West Grass Valley/	APN 08-361-11				
*P2.	<b>Location:</b> $\Box$ Not for Publication	Unrestricted	*a.	County: Nev	rada	
*b.	USGS 7.5' Quad: Grass Valley, CA					
с.	Address: 318 Pleasant Street	City: Grass	Valley	Zip: 95945		
d.	<b>UTM:</b> (Give more than one for large and/or	linear resources) N/A		Z	one: N/A	
е.	Other Locational Data: The subject p	roperty is located on	the north side	of Pleasant Stre	eet.	
*P3a.	Description:					
The	property consists of a single-story, y	vood-frame Cottag	e style resid	ence Charac	ter defining	features of the residence

The property consists of a single-story, wood-frame, Cottage style residence. Character defining features of the residence include a cross-gable clipped roof clad with asphalt shingles, asymmetric fenestration, closed eaves, a front facing clipped gable with a pair of 6 over 1 light sash windows flanked by wood shutters and a louvered gable vent, and to the left a shed roof porch that encloses the front paneled replacement wood door, and a triple window with a 4 light, 8 light, and 4 light facing the street, horizontal wide board exterior siding, and a gable extension to the north or right of the house. The front yard is landscaped with mature trees, a lawn, and a privacy fence around the front of the house that forms a patio.

# \*P3b. Resource Attributes: HP-2, single-family property.

**\*P4.** Resources Present: ⊠ Building □ Structure □ Object □ Site □ District ⊠ Element of District



**P5b. Description of Photo:** View looking north at the residence.

**\*P6.** Date Constructed/Age and Sources: ■ Historic Circa 1930; Sanborn Fire Insurance Maps, Grass Valley, CA.

**\*P7. Owner and Address:** Lois M. Robinson, Trustee,

143 Carpenter Street, Grass Valley, CA 95945. **\*P8. Recorded by:** Dana E. Supernowicz, Architectural

**Po. Recorded by:** Dana E. Supernowicz, Architectural Historian, Historic Resource Associates, 2001 Sheffield Drive, El Dorado Hills, CA 95762.

**\*P9.** Date Recorded: April 28, 2009

\*P10. Type of Survey: ■ Architectural

**Describe:** Historical Resources Inventory, Grass Valley 1872 Townsite.

**\*P11. Report Citation:** City of Grass Valley Historical Resources Inventory, Grass Valley, Nevada County, California. Prepared for the City of Grass Valley, 125 East Main Street, Grass Valley, CA 95945. Prepared by Historic Resource Associates, 2001 Sheffield Drive, El Dorado Hills, CA 95762.

DEPAR	f California — The Resources Agency TMENT OF PARKS AND RECREATION <b>IARY RECORD</b>	Primary # HRI # Trinomial NRHP Status Coo	de	
	Other Listings Review Code	Reviewer	Date	Historic Rating: 2
Page 1	of 1	*Resource Na	ame or #: 318 Wash	nington Street
P1.	Other Identifier: West Grass Valley/APN 08-274-06			
*P2.	<b>Location:</b> Involve Not for Publication	*a. Count	<b>y:</b> Nevada	
*b.	USGS 7.5' Quad: Grass Valley, CA	Date: revised 1973		
c.	Address: 318 Washington Street	City: Grass Valley	Zip: 95945	
d.	UTM: (Give more than one for large and/or linear resources) N	/A	Zone: N/A	
e.	Other Locational Data: The subject property is located		ngton Street.	
*P3a.	Description:		-	

The property consists of a single-story, wood-frame, Late Victorian style residence. Character defining features of the residence include its cross-gable design, large window in the front gable attic, unusual tear-drop wood shingles filling the upper front gable, replaced horizontal (possibly) aluminum exterior siding, angled front entry with side panels and a wood and stained-glass Victorian entry door inside a offset hip roof porch with turned wood Victorian columns and replaced balustrades and stairs, replaced single and paired 1 over 1 light metal sash windows, vertical boards on the foundation skirt, and a corrugated metal shed or garage in the rear yard. The house is sited on a gently sloping lot and the front yard is landscaped with a rose bushes, incense cedar trees, and a white picket fence.

#### \*P3b. Resource Attributes: HP-2 single family property.

\*P4. Resources Present: 🗵 Building 🗆 Structure 🗆 Object 🗆 Site 🗆 District 🖾 Element of District



**P5b. Description of Photo:** View looking west at the residence.

**\*P6.** Date Constructed/Age and Sources: ■ Historic Circa 1890. City of Grass Valley Historical Files; Sanborn Fire Insurance Maps, Grass Valley, CA.

**\*P7. Owner and Address:** Wayne E. and Tracie L. Laiosa, Trustees, 318 Washington Street, Grass Valley, CA 95945.

**\*P8. Recorded by:** Dana E. Supernowicz, Architectural Historian, Historic Resource Associates, 2001 Sheffield Drive, El Dorado Hills, CA 95762.

**\*P9. Date Recorded:** June 20, 2009

\*P10. Type of Survey: ■ Architectural

**Describe:** Historical Resources Inventory, Grass Valley 1872 Townsite.

**\*P11. Report Citation:** City of Grass Valley Historical Resources Inventory, Grass Valley, Nevada County, California. Prepared for the City of Grass Valley, 125 East Main Street, Grass Valley, CA 95945. Prepared by Historic Resource Associates, 2001 Sheffield Drive, El Dorado Hills, CA 95762.

State of California — The Resources Agency DEPARTMENT OF PARKS AND RECREATION		Primary # HRI #		
PRIN	MARY RECORD	Trinomial NRHP Status Cod		
	Other Listings Review Code	Reviewer	Date	Historic Rating: 2
Page 1	of 1	*Resou	urce Name or #:	319 Buena Vista Street
P1. *P2. *b. c. d. e. *P3a.	Other Identifier: South Grass Valley/APN 08-510-30Location: □ Not for Publication ■ UnrestrictedUSGS 7.5' Quad: Grass Valley, CAAddress: 319 Buena Vista StreetCity: GrassUTM: (Give more than one for large and/or linear resources)Other Locational Data: The subject property is located adjDescription:	ate: revised 1973 Valley <b>Zip:</b> 9 N/A	Zone: N/A	
hom louv	property consists of a single-story, wood-frame Craftsma ne include its moderately pitched front gable roof clad vered attic ventilation in top of gable, asbestos tile siding, 6 Il enclosed porch area for front entryway with cement sta	with asphalt shingle over 1 light, 1 over	es, brick chimney 1 light and single	v, exposed rafters, arched light wood-sash windows,

and railing. Cement walkway, lawn and rose bushes.

#### **\*P3b. Resource Attributes:** HP-2, single-family property.

- \*P4. Resources Present: 🗵 Building 🗆 Structure 🗆 Object 🗆 Site 🗆 District 🖾 Element of District
  - P5. Photograph or Drawing (Photograph required for buildings, structures, and objects.)

**P5b. Description of Photo:** View looking at the residence from Buena Vista Street.

\*P6. Date Constructed/Age and Sources: ■ Historic 1930s. City of Grass Valley Historical Files; Sanborn Fire Insurance Maps, Grass Valley, CA.

**\*P7. Owner and Address:** Melba J. Polglase, Trustee, 319 Buena Vista Street, Grass Valley, CA 95945.

**\*P8. Recorded by:** Dana E. Supernowicz, Architectural Historian, Historic Resource Associates, 2001 Sheffield Drive, El Dorado Hills, CA 95762.

**\*P9. Date Recorded:** April 28, 2009

\*P10. Type of Survey: ■ Architectural

**Describe:** Historical Resources Inventory, Grass Valley 1872 Townsite.


**\*P11. Report Citation:** City of Grass Valley Historical Resources Inventory, Grass Valley, Nevada County, California. Prepared for the City of Grass Valley, 125 East Main Street, Grass Valley, CA 95945. Prepared by Historic Resource Associates, 2001 Sheffield Drive, El Dorado Hills, CA 95762.

State of California — The Resources Agency DEPARTMENT OF PARKS AND RECREATION		Primary # HRI #			
PRIN	MARY RECORD		Trinomial_ NRHP Sta	tus Code	
		Other Listings Review Code	_ Reviewer	Date	Historic Rating: 2
Page 1	of 1			*Resource Name or #:	319 East Main Street
P1. *P2. *b. c. d. e. *P3a.	Other Identifier: West Grass Valley/A Location: D Not for Publication USGS 7.5' Quad: Grass Valley, CA Address: 319 East Main Street UTM: (Give more than one for large an Other Locational Data: The subject p Description:	Unrestricted Da City: Grass d/or linear resources)	N/A	<b>Zip:</b> 95945 <b>Zone:</b> N/A	
of E	property consists of a single-story, we . Main Street and to the west of SR 49 a asphalt shingles, a bay window on	9. Character definin	g features of	the residence include a	hipped and gable roof clad

with asphalt shingles, a bay window on the right with a closed gable having a louvered vent and fish-scale shingles, and replaced metal-sash windows, a <sup>1</sup>/<sub>2</sub> porch with a paneled front wood entry door and square replaced porch columns, and horizontal exterior shiplap siding. The front yard is landscaped with mature trees and a white picket fence.

#### **\*P3b. Resource Attributes:** HP-2, single-family property.

\*P4. Resources Present: ⊠ Building □ Structure □ Object □ Site □ District



**P5b. Description of Photo:** View looking south at the residence.

Element of District

**\*P6.** Date Constructed/Age and Sources: ■ Historic Circa 1895; Sanborn Fire Insurance Maps, Grass Valley, CA.

**\*P7. Owner and Address:** Timothy J. Harrington et al., 13445 Tall Oaks Place, Nevada City, CA 95959.

**\*P8. Recorded by:** Dana E. Supernowicz, Architectural Historian, Historic Resource Associates, 2001 Sheffield Drive, El Dorado Hills, CA 95762.

**\*P9. Date Recorded:** April 28, 2009

\*P10. Type of Survey: ■ Architectural

**Describe:** Historical Resources Inventory, Grass Valley 1872 Townsite.

**\*P11. Report Citation:** City of Grass Valley Historical Resources Inventory, Grass Valley, Nevada County, California. Prepared for the City of Grass Valley, 125 East Main Street, Grass Valley, CA 95945. Prepared by Historic Resource Associates, 2001 Sheffield Drive, El Dorado Hills, CA 95762.

State of California — The Resources Agency DEPARTMENT OF PARKS AND RECREATION <b>PRIMARY RECORD</b>		Primary # HRI # Trinomial NRHP Status Code			
		Other Listings Review Code	Reviewer	Date	Historic Rating: 2
Page 1	of 1			*Resource Name or #:	319 Marshall Street
P1.	Other Identifier: South Grass Valley/A	PN 08-510-22			
*P2.	<b>Location:</b> D Not for Publication	Inrestricted	*a.	County: Nevada	
*b.	USGS 7.5' Quad: Grass Valley, CA	I	Date: revised 19	973	
c.	Address: 319 Marshall Street	City: Gras	s Valley	Zip: 95945	
d.	<b>UTM:</b> (Give more than one for large and/or l	,		Zone: N/A	
е.	Other Locational Data: The subject pr	roperty is located or	n the east side o	f Marshall Street.	
*P3a.	Description:				
	property consists of a single-story, wood- e include a narrow, horizontal massing, a				

home include a narrow, horizontal massing, a moderately gently sloping gable roof, a hipped roof full front porch with turned Victorian style columns, and fret-sawn replacement balustrades including the stairway leading to the front entry, replacement windows with original openings underneath the porch, and a combination of v-groove and wood shiplap horizontal siding. A single car garage sits to the rear and left side of the residence. The front yard is landscaped with a large mature tree, lawn, planting beds, and a divided concrete driveway. The home resembles 309 Marshall Street and both were likely built by the same contractor at the same time.

# **\*P3b. Resource Attributes:** HP-2, single-family property.

*P4.	<b>Resources Present:</b> I Building	□ Structure □ Object	□ Site	□ District	Element of District
------	--------------------------------------	----------------------	--------	------------	---------------------



**P5b.** Description of Photo: View looking east at the residence.

**\*P6.** Date Constructed/Age and Sources: ■ Historic Circa 1910; Sanborn Fire Insurance Maps, Grass Valley, CA.

**\*P7. Owner and Address:** William and Diane Case, 11696 Mathis Way, Grass Valley, CA 95945.

**\*P8. Recorded by:** Dana E. Supernowicz, Architectural Historian, Historic Resource Associates, 2001 Sheffield Drive, El Dorado Hills, CA 95762.

\*P9. Date Recorded: October 10, 2009

\*P10. Type of Survey: ■ Architectural

**Describe:** Historical Resources Inventory, Grass Valley 1872 Townsite.

**\*P11. Report Citation:** City of Grass Valley Historical Resources Inventory, Grass Valley, Nevada County, California. Prepared for the City of Grass Valley, 125 East Main Street, Grass Valley, CA 95945. Prepared by Historic Resource Associates, 2001 Sheffield Drive, El Dorado Hills, CA 95762.

State of California — The Resources Agency DEPARTMENT OF PARKS AND RECREATION <b>PRIMARY RECORD</b>		Primary # HRI # Trinomial NRHP Status Code				
		Other Listings Review Code	_ Reviewe	r	Date	Historic Rating: 2
Page 1 of 1       *Resource Name or #: 319 Neal Street					319 Neal Street	
<ul> <li>P1. Other Identifier: West Grass Valley/APN 08-364-01/Heritage Home No. 19/Hanson House</li> <li>*P2. Location: □ Not for Publication ■ Unrestricted *a. County: Nevada</li> <li>*b. USGS 7.5' Quad: Grass Valley, CA Date: revised 1973</li> <li>c. Address: 319 Neal Street City: Grass Valley Zip: 95945</li> <li>d. UTM: (Give more than one for large and/or linear resources) N/A Zone: N/A</li> <li>e. Other Locational Data: The subject property is located on the corner of Neal and Mill Street.</li> <li>*P3a. Description:</li> </ul>						
	property consists of a 1 <sup>1</sup> /2-story, wood-			•		e

the residence include its "L" shaped massing, rear gable addition, a moderately sloping gable roof clad with asphalt shingles, boxed eaves, a small louvered gable vent, a pair of 6 of 6 wood sash windows, hipped roof front porch supported by turned wood columns, turned balustrades, horizontal wood shiplap exterior siding, a ground floor front gable 6 over 6 light wood-sash window, front paneled entry door with side lights and top light or transom, a single-story gable extension running perpendicular to the left of the main gable with a brick chimney atop the roof. The front yard is landscaped with mature trees, hedges, a lawn, and a vertical board and picket style fence abutting a low concrete retaining wall. The residence, reportedly built by the Coleman family who owned the home across the street, was later occupied by Caroline Mead Hanson.

### **\*P3b. Resource Attributes:** HP-2, single-family property.

\*P4. Resources Present: 🗵 Building 🗆 Structure 🗖 Object 🗖 Site 🗖 District 🖾 Element of District



**P5b. Description of Photo:** View looking southeast at the residence.

\*P6. Date Constructed/Age and Sources: ■ Historic Circa 1870-1875. City of Grass Valley Historical Files; Sanborn Fire Insurance Maps, Grass Valley, CA; Heritage Homes of Grass Valley, 2008, p. 12.

**\*P7. Owner and Address:** Reynold Johnson III and Kathleen Johnson, Trustee, 130 East Main Street, Grass Valley, CA 95945.

**\*P8. Recorded by:** Dana E. Supernowicz, Architectural Historian, Historic Resource Associates, 2001 Sheffield Drive, El Dorado Hills, CA 95762.

**\*P9.** Date Recorded: April 28, 2009

\*P10. Type of Survey: ■ Architectural

**Describe:** Historical Resources Inventory, Grass Valley 1872 Townsite.

**\*P11. Report Citation:** City of Grass Valley Historical Resources Inventory, Grass Valley, Nevada County, California. Prepared for the City of Grass Valley, 125 East Main Street, Grass Valley, CA 95945. Prepared by Historic Resource Associates, 2001 Sheffield Drive, El Dorado Hills, CA 95762.

State of California — The Resources Agency DEPARTMENT OF PARKS AND RECREATION <b>PRIMARY RECORD</b>			Primary # HRI # Trinomial NRHP Status Code		
		ther Listings eview Code	Reviewer	Date	Historic Rating: 2
Page 1	of 1		*Resource Na	ame or #: 320 Wasl	hington Street
P1.	Other Identifier: West Grass Valley/APN	08-274-05			
*P2.	<b>Location:</b> Dot for Publication Unro			<b>y:</b> Nevada	
*b.	USGS 7.5' Quad: Grass Valley, CA		Date: revised 1973		
c.	Address: 320 Washington Street	(	City: Grass Valley	<b>Zip:</b> 95945	
<b>d. UTM:</b> (Give more than one for large and/or linear resources) N/A		A Zone: N/A			
e. Other Locational Data: The subject property is located on the west side of Washington Street.					
*P3a.	Description:				

The property consists of a single-story, wood-frame, Craftsman Cottage style residence. Character defining features of the residence include its simple horizontal massing, gently sloping front gable roof, narrow wood beveled horizontal exterior shiplap siding, square louvered attic vent, replaced metal or wrought-iron porch columns, and fill railing clad with narrow horizontal beveled siding, pairs and single 1 over 1 light wood-sash windows, and a short set of wood stairs leading to the front entry door with a wood screen door centered between the two windows under the porch. The front yard is landscaped with trees, shrubs, and a wire fence.

#### **\*P3b. Resource Attributes:** HP-2 single family property.

\*P4. Resources Present: I Building I Structure I Object I Site I District I Element of District



**P5b. Description of Photo:** View looking west at the residence.

**\*P6.** Date Constructed/Age and Sources: ■ Historic Circa 1910-1930. City of Grass Valley Historical Files; Sanborn Fire Insurance Maps, Grass Valley, CA.

**\*P7. Owner and Address:** Maureen E. Mitchell, 543 Ramsell, San Francisco, CA 94132.

**\*P8. Recorded by:** Dana E. Supernowicz, Architectural Historian, Historic Resource Associates, 2001 Sheffield Drive, El Dorado Hills, CA 95762.

**\*P9. Date Recorded:** June 20, 2009

\*P10. Type of Survey: ■ Architectural

**Describe:** Historical Resources Inventory, Grass Valley 1872 Townsite.

**\*P11. Report Citation:** City of Grass Valley Historical Resources Inventory, Grass Valley, Nevada County, California. Prepared for the City of Grass Valley, 125 East Main Street, Grass Valley, CA 95945. Prepared by Historic Resource Associates, 2001 Sheffield Drive, El Dorado Hills, CA 95762.

State of California — The Resources Agency DEPARTMENT OF PARKS AND RECREATION <b>PRIMARY RECORD</b>		HRI # Trinomial	····			
	Other Listings Review Code	Reviewer	Date	Historic Rating: 2		
Page 1 of 1		*Reso	ource Name or #:	321 Buena Vista Street		
<ul> <li>P1. Other Identifier: South Grass Valley</li> <li>*P2. Location: □ Not for Publication</li> <li>*b. USGS 7.5' Quad: Grass Valley, CA</li> <li>c. Address: 321 Buena Vista Street</li> <li>d. UTM: (Give more than one for large a</li> <li>e. Other Locational Data: The subject</li> <li>*P3a. Description:</li> </ul>	Unrestricted D City: Grass nd/or linear resources)	ate: revised 1973 Valley Zip: N/A	<b>ty:</b> Nevada 95945 <b>Zone:</b> N/A Vista Street.			
<b>*P3a. Description:</b> The property consists of a single-story, wood-frame Craftsman Bungalow style residence that fronts Buena Vista Street. Character defining features of the home include its two low pitched front gable roofs clad with asphalt shingles, a stucco chimney with metal cap, stucco exterior, 8-over-1 light vinyl windows, a partial width porch with two large squared stucco porch supports resting on a solid stucco balustrade with an entrance opening and a paneled, six-light front entry door. Wooden lattice front fence and shrubs on left side of house.						
*P3b.Resource Attributes: HP-2, single-*P4.Resources Present: ⊠ Building	5115	t 🗆 Site 🗆 Distr	rict 🛛 Elemen	t of District		

P5. Photograph or Drawing (Photograph required for buildings, structures, and objects.)



**P5b. Description of Photo:** View looking from Buena Vista Street

\*P6. Date Constructed/Age and Sources: ■ Historic Circa 1930. City of Grass Valley Historical Files; Sanborn Fire Insurance Maps, Grass Valley, CA.

**\*P7. Owner and Address:** Megan T. MacDonald, 321 Buena Vista Street, Grass Valley, CA 95945.

**\*P8. Recorded by:** Dana E. Supernowicz, Architectural Historian, Historic Resource Associates, 2001 Sheffield Drive, El Dorado Hills, CA 95762.

\*P9. Date Recorded: April 28, 2009

\*P10. Type of Survey: ■ Architectural

**Describe:** Historical Resources Inventory, Grass Valley 1872 Townsite.

**\*P11. Report Citation:** City of Grass Valley Historical Resources Inventory, Grass Valley, Nevada County, California. Prepared for the City of Grass Valley, 125 East Main Street, Grass Valley, CA 95945. Prepared by Historic Resource Associates, 2001 Sheffield Drive, El Dorado Hills, CA 95762.

DEPARTMENT OF PARKS AND RECREATION		Primary # HRI #			
		Trinomial			
NRHP Status Code					
	Other Listings				
	Review Code	Reviewer	Date	Historic Rating: 2	
Page 1 of 1		*Resou	rce Name or #:	322 Buena Vista Street	
<ul><li>P1. Other Identifier: South Grass Vall</li><li>*P2. Location: □ Not for Publication</li></ul>	•	*a. County	: Nevada		
<b>*b.</b> USGS 7.5' Quad: Grass Valley, C.	A Dat	te: revised 1973			
c. Address: 322 Buena Vista Street	City: Grass V				
<ul> <li>d. UTM: (Give more than one for large</li> <li>e. Other Locational Data: The subject</li> </ul>			<b>Zone:</b> N/A /ista Street.		
P3a. Description:					
The property consists of a one and one-half story, wood-frame Gold Rush style residence. Character defining features of the home include its moderately pitched front gable roof design and lower gable porch roof clad with asphalt shingles, both displaying exposed rafters, window in lower gable porch roof, asbestos tile siding, 1-over-1 light windows with aluminum awning over left front window, partial width porch with turned columns, and a wooden front entrance staircase with iron railing. Cement walkway, lawn and mature trees including large fir in front yard.					
*P3b.       Resource Attributes: HP-2, single         *P4.       Resources Present: ⊠ Building		ot □ Site □ Dis	strict 🖾 Ele	ement of District	
P5. Photograph or Drawing (Pho structures, and objects.)	tograph required for building	Vista Street.	•	<b>o:</b> View looking from Buena	



**\*P6.** Date Constructed/Age and Sources: ■ Historic Circa 1920. City of Grass Valley Historical Files; Sanborn Fire Insurance Maps, Grass Valley, CA.

**\*P7. Owner and Address:** Florence A. Wilcox, 322 Buena Vista Street, Grass Valley, CA 95945.

**\*P8. Recorded by:** Dana E. Supernowicz, Architectural Historian, Historic Resource Associates, 2001 Sheffield Drive, El Dorado Hills, CA 95762.

**\*P9.** Date Recorded: April 28, 2009

\*P10. Type of Survey: ■ Architectural

**Describe:** Historical Resources Inventory, Grass Valley 1872 Townsite.

**\*P11. Report Citation:** City of Grass Valley Historical Resources Inventory, Grass Valley, Nevada County, California. Prepared for the City of Grass Valley, 125 East Main Street, Grass Valley, CA 95945. Prepared by Historic Resource Associates, 2001 Sheffield Drive, El Dorado Hills, CA 95762.

State of California — The Resources Agency DEPARTMENT OF PARKS AND RECREATION	Primary # HRI #				
PRIMARY RECORD	HKI # Trinomial				
	NRHP Status Code				
Other Listings Review Code	Reviewer Date Historic Rating: 2				
Page 1 of 1	*Resource Name or #: 323 Buena Vista Street				
<ul> <li>c. Address: 323 Buena Vista Street City: Grass V.</li> <li>d. UTM: (Give more than one for large and/or linear resources) N.</li> <li>e. Other Locational Data: The subject property is located adjact</li> <li>*P3a. Description:</li> </ul> The property consists of a one and one-half story, wood-framt defining features of the home include its moderately-pitched f shingles, horizontal wood clapboard siding, 1-over-1 light	A Zone: N/A cent to Buena Vista Street. e Gold Rush Vernacular Bungalow style residence. Character ront gable roof and lower gabled porch roof clad with asphalt wood-sash windows, partial width front porch with squared oard siding. Cement walkway circumvents the residence and a				
<ul> <li>*P3b. Resource Attributes: HP-2, single-family property.</li> <li>*P4. Resources Present: ⊠ Building □ Structure □ Object</li> <li>P5. Photograph or Drawing (Photograph required for building structures, and objects.)</li> </ul>					

State of California — The Resources Agency DEPARTMENT OF PARKS AND RECREATION	Primary # HRI #					
PRIMARY RECORD	Trinomial					
	NRHP Status Code					
Other Listings Review Code	Reviewer Date Historic Rating: 2					
Page 1 of 1	*Resource Name or #: 323 Marshall Street					
<ul> <li>P1. Other Identifier: South Grass Valley/APN 08-510-23</li> <li>*P2. Location: □ Not for Publication ■ Unrestricted</li> <li>*b. USGS 7.5' Quad: Grass Valley, CA Date</li> <li>c. Address: 323 Marshall Street City: Grass Valley, CA Date</li> <li>d. UTM: (Give more than one for large and/or linear resources) No</li> <li>e. Other Locational Data: The subject property is located on the second of the</li></ul>	I/A Zone: N/A					
The property consists of a single-story, wood-frame, Craftsman style residence that fronts Marshall Street. Character defining features of the home include a full front porch with truncated columns, filled railing with wood? shiplap horizontal siding which matches the reset of the house, a long wooden contemporary wooden staircase, and a elevated design that includes a basement or lower floor living area with sash windows. The house sits on a upslope lot and the front yard is landscaped with large mature trees, shrubs, groundcover a wood retaining wall, and divided concrete driveway.						
<ul> <li>*P3b. Resource Attributes: HP-2, single-family property.</li> <li>*P4. Resources Present: ⊠ Building □ Structure □ Object □ Site □ District ⊠ Element of District</li> </ul>						
P5. Photograph or Drawing (Photograph required for building structures, and objects.)	<ul> <li>P5b. Description of Photo: View looking east at the residence.</li> <li>*P6. Date Constructed/Age and Sources: ■ Historic Circa 1910; Sanborn Fire Insurance Maps, Grass Valley, CA.</li> <li>*P7. Owner and Address: Benetta Luzmoor et al., 325 Marshall Street, Grass Valley, CA 95945.</li> <li>*P8. Recorded by: Dana E. Supernowicz, Architectural Historian, Historic Resource Associates, 2001 Sheffield Drive, El Dorado Hills, CA 95762.</li> <li>*P9. Date Recorded: October 10, 2009</li> <li>*P10. Type of Survey: ■ Architectural</li> </ul>					

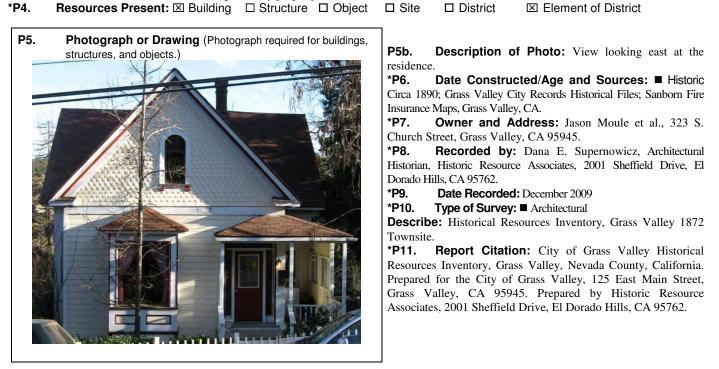
**Describe:** Historical Resources Inventory, Grass Valley 1872 Townsite.

**\*P11. Report Citation:** City of Grass Valley Historical Resources Inventory, Grass Valley, Nevada County, California. Prepared for the City of Grass Valley, 125 East Main Street, Grass Valley, CA 95945. Prepared by Historic Resource Associates, 2001 Sheffield Drive, El Dorado Hills, CA 95762.

State of California — The Resources Agency DEPARTMENT OF PARKS AND RECREATION <b>PRIMARY RECORD</b>		Primary # HRI # Trinomial NRHP Status Co					
		Other Listings Review Code	Reviewer	Date	Historic Rating: 2		
Page 1 of 1			*Resource N	*Resource Name or #: 323 South Church Street			
P1.	Other Identifier: West Grass Valley/A	APN 08-405-09					
*P2.	Location:  Not for Publication	Unrestricted	*a. Coun	<b>ty:</b> Nevada			
*b.	USGS 7.5' Quad: Grass Valley, CA		Date: revised 1973				
с.	Address: 323 South Church Street		City: Grass Valley	Zip: 95945			
d. UTM: (Give more than one for large and/or linear resources) N		es) N/A	) N/A Zone: N/A				
е.	e. Other Locational Data: The subject property is located on the east side of S. Church Street.						
*P3a.	Description:						

The property consists of a single-story with basement, wood-frame, Late Victorian vernacular folk style residence. Character defining features of the residence include a steep sloping cross-gable roof clad with asphalt shingles, corbeled brick chimney atop the roof, fish-scale, diamond, and octagon-shaped wood shingles in the gable end facing S. Church Street, shiplap siding, a plain frieze in the gable end along with an arched attic window, boxed gable ends, a square bay window offset slightly from the central gable with a fixed window (likely a later addition), and a replaced lower front hipped gable roof porch to the right that leads to a contemporary entry door. All the windows have been replaced. The front of the parcel includes a white picket fence and shrubs. The house sits on a sloping lot towards the east.

# **\*P3b. Resource Attributes:** HP-2, single-family property



State of California — The Resources Agency DEPARTMENT OF PARKS AND RECREATION PRIMARY RECORD		Primary # HRI # Trinomial			
		NRHP Status Code_			
	Other Listings Review Code	_ Reviewer	_ Date	_ Historic Rating: 2	
Page 1 of 1		*Resource Name or #:	323, 325, 327, 3	331 & 333 Pleasant Street	
<ul> <li>P1. Other Identifier: West Grass Valley/A</li> <li>*P2. Location: □ Not for Publication ■</li> <li>*b. USGS 7.5' Quad: Grass Valley, CA</li> <li>c. Address: 323, 325, 327, 331 &amp; 333 Ple</li> <li>d. UTM: (Give more than one for large and/</li> <li>e. Other Locational Data: The subject pr</li> <li>*P3a. Description:</li> </ul>	Unrestricted Da asant Street /or linear resources) N	*a. County: N te: revised 1973 City: Grass Valley /A	evada Zip: 9 Zone: N/A	15945	
The property consists of five, single-story, central courtyard and accessed by brick wa exposed rafter tails, horizontal metal or asb stoops and small shed roof porches. Some mature trees, shrubs, lawns, and walkways.	alkways. Character bestos exterior sidin	defining features of the g, 1 over 1 light sash w	cottages includindows, full fro	de hip roof designs, with ont porches with concrete	
<ul> <li>*P3b. Resource Attributes: HP-3, multiple-1</li> <li>*P4. Resources Present: ⊠ Building □</li> </ul>		ct 🗆 Site 🗆 Distri	ct 🛛 Elen	nent of District	
P5. Photograph or Drawing (Photogra	ph required for building	gs, <b>P5b. Descript</b>		: View looking east at the	



front of the rental court.

\*P6. Date Constructed/Age and Sources: ■ Historic Circa 1920s; Sanborn Fire Insurance Maps, Grass Valley, CA.

\*P7. Owner and Address: CitiMortgage, Inc., 1000 Technology Drive MS-314, O'Fallon, MO; Linda Riley, POB 1607, Grass Valley, CA 95945; Sachiko M. Spiierings, 327 Pleasant Street, Grass Valley, CA 95945; John Ziaja, Trustee, 177 Idora Avenue, San Francisco, CA 94127; Cathleen Clothier et al., 333 Pleasant Street, Grass Valley, CA 95945.

\*P8. Recorded by: Dana E. Supernowicz, Architectural Historian, Historic Resource Associates, 2001 Sheffield Drive, El Dorado Hills, CA 95762.

\***P**9. Date Recorded: April 28, 2009

\*P10. Type of Survey: ■ Architectural

Describe: Historical Resources Inventory, Grass Valley 1872 Townsite.

\*P11. Report Citation: City of Grass Valley Historical Resources Inventory, Grass Valley, Nevada County, California. Prepared for the City of Grass Valley, 125 East Main Street, Grass Valley, CA 95945. Prepared by Historic Resource Associates, 2001 Sheffield Drive, El Dorado Hills, CA 95762.

State of California — The Resources Agency DEPARTMENT OF PARKS AND RECREATION <b>PRIMARY RECORD</b>		Primary # HRI # Trinomial NRHP Status Code			
		Other Listings Review Code _	Reviewer	Date	Historic Rating: 2
Page 1 of 1   *Resource Name or #: 324 Alta S			: 324 Alta Street		
P1. *P2. *b. c. d. e. *P3a.	Other Identifier: West Grass Valley/Al Location: □ Not for Publication ■ USGS 7.5' Quad: Grass Valley, CA Address: 324 Alta Street City: Grass UTM: (Give more than one for large and Other Locational Data: The subject p Description:	Unrestricted Valley /or linear resource	,	Zone: N/A	

The property consists of a single-story, wood-frame Ranch style residence. Character defining features of the home include its low-pitched side-gabled roof and pedimented portico, its roofs clad with asphalt shingles, brick chimney, projecting eaves, exposed rafter tails, asbestos shingle siding, 6-over-6 light wood sash windows, the window located at the north corner of the façade accented by a small aluminum awning, front entry portico with wrought iron porch supports and balustrades, concrete staircase with similar wrought iron railing and balustrades, and a wood lighted front entry door with decorative screen. An attached garage is located on the south side of the residence. The Craftsman residence is accented by its original decorative wire fence with iron posts, cement walkway, small front lawn and numerous shrubs. In 1872 the property was owned by O.F. Harrison.

## **\*P3b. Resource Attributes:** HP-2, single-family property.

- \*P4. Resources Present: Imes Building □ Structure □ Object □ Site
  - <text><text>

**P5b. Description of Photo:** View looking east at the residence from North Auburn Street.

I Element of District

**\*P6.** Date Constructed/Age and Sources: ■ Historic Circa 1930; City of Grass Valley Historical Files; Sanborn Fire Insurance Maps, Grass Valley, CA;.

**\*P7. Owner and Address:** Otis & Marian Ray, Trustees, 20298 Buckridge Rd., Grass Valley, CA 95949.

**\*P8. Recorded by:** Dana E. Supernowicz, Architectural Historian, Historic Resource Associates, 2001 Sheffield Drive, El Dorado Hills, CA 95762.

\*P9. Date Recorded: April 28, 2009

□ District

\*P10. Type of Survey: ■ Architectural

**Describe:** Historical Resources Inventory, Grass Valley 1872 Townsite.

**\*P11. Report Citation:** City of Grass Valley Historical Resources Inventory, Grass Valley, Nevada County, California. Prepared for the City of Grass Valley, 125 East Main Street, Grass Valley, CA 95945. Prepared by Historic Resource Associates, 2001 Sheffield Drive, El Dorado Hills, CA 95762.

DEPARTMENT OF PARKS AND RECREATION PRIMARY RECORD		Primary # HRI # Trinomial NRHP Status Code			
	Other Listings Review Code	Reviewer		Date	Historic Rating: 2
Page 1 of 1			*Resource	Name or #: 324	Marshall Street
<ul> <li>P1. Other Identifier: South Grass Valley/A</li> <li>*P2. Location: □ Not for Publication</li> <li>*b. USGS 7.5' Quad: Grass Valley, CA</li> <li>c. Address: 324 Marshall Street</li> <li>d. UTM: (Give more than one for large and</li> <li>e. Other Locational Data: The subject p</li> <li>*P3a. Description:</li> </ul>	Unrestricted Date City: Grass Va //or linear resources) N/A	4	Zip: 9594	5 <b>Zone:</b> N/A	
The property consists of a single-story, we features of the home include a moderately porch with turned columns, two pairs of per- front entry door, wood shingles of various house. The house sits on a downslope lo groundcover. To the left of the house is a s	steep gable roof with priod 2 over 2 light we shapes in the front ga t and the front yard	a rooftop b ood-sash wi ble, and w is landscap	rick chimney indows below ood shiplap	y, a large attic w w the porch flan exterior siding	vindow, a replaced front iking a wooden paneled on the remainder of the
*P3b.Resource Attributes: HP-2, single-fa*P4.Resources Present: ⊠ Building □		□ Site	Distric	t 🛛 Eleme	ent of District
P5. Photograph or Drawing (Photograstructures, and objects.)	ph required for buildings	resident *P6. Circa 18 *P7. Marsha *P8. Historia: Dorado *P9. *P10. Descri Townsi *P11. Resource Prepare Grass	ce. Date Con 390; Sanborn Ff Owner a Ill Street, Grass Recorded n, Historic Re Hills, CA 9576 Date Reco Type of Su ibe: Historica te. Report C ces Inventory. ed for the Cit Valley, CA	structed/Age a ire Insurance Maps nd Address: s Valley, CA 959 I by: Dana E. esource Associates 2. orded: October 10 irvey: Architect al Resources Invo itation: City o , Grass Valley, N y of Grass Valle 95945. Prepare	Supernowicz, Architectural s, 2001 Sheffield Drive, El 9, 2009
*Attachments: Property Location Map					

\*Required Information

State of California — The Resources Agency DEPARTMENT OF PARKS AND RECREATION <b>PRIMARY RECORD</b>	Primary # HRI # Trinomial NRHP Status Code		
Other Listings Review Code	_ Reviewer D	ate Historic Rating: 2	
<ul><li>Page 1 of 1</li><li>P1. Other Identifier: West Grass Valley/APN 08-320-15</li></ul>	*Resource Nan	ne or #: 325 East Main Street	
*P2. Location: □ Not for Publication ■ Unrestricted	/A Zone	9: N/A	
The property consists of a single-story, wood-frame, Queen An SR-49. Character defining features of the residence include a frieze below the gable, horizontal board shiplap exterior sidir wood balustrades, 1 over 1 light wood-sash windows, a panel landscaped with mature trees and a screened fence.	nipped and gable roof, asymmetry, a hipped roof <sup>1</sup> / <sub>2</sub> porch w	metric fenestration, closed eaves, a with chamfered wood columns and	
<ul> <li>*P3b. Resource Attributes: HP-2, single-family property.</li> <li>*P4. Resources Present: ⊠ Building □ Structure □ Obje</li> </ul>	ct □ Site □ District	☑ Element of District	
P5. Photograph or Drawing (Photograph required for building structures, and objects.)	the residence. *P6. Date Construct Circa 1890; Sanborn Fire Ins *P7. Owner and A Valley, CA 95945. *P8. Recorded by: Historian, Historic Resource Dorado Hills, CA 95762. *P9. Date Recorded *P10. Type of Survey: Describe: Historical Res Townsite. *P11. Report Citation Resources Inventory, Grass Prepared for the City of Grass Valley, CA 9594		

	f California — The Resources Agency TMENT OF PARKS AND RECREATION		Primary # HRI #	E		
PRIM	IARY RECORD		Trinomial NRHP Sta	atus Code		
	Other I	Listings				
	Review	w Code	Reviewer	r	Date	_ Historic Rating: 2
Page 1	of 2		*Resc	ource Name or	<b>#:</b> 326 Mill S	Street
P1.	Other Identifier: West Grass Valley/APN 08-40	05-08				
*P2.	Location:  Not for Publication Unrest	tricted	*a.	County: Neva	ada	
*b.	USGS 7.5' Quad: Grass Valley, CA	Date	e: revised 1			
с.	Address: 326 Mill Street	City: Grass Va	alley	Zip: 95945		
d.	UTM: (Give more than one for large and/or linear	r resources) N/.	A	Zo	one: N/A	
е.	Other Locational Data: The subject property i	is located on the	e west side	of Mill Street.		
*P3a.	Description:					
	property consists of a single-story, wood-fra		•		U	

The property consists of a single-story, wood-frame, Craftsman style residence. Character defining features of the residence include a shallow sloping gable roof clad with asphalt shingles, a secondary gable porch roof that forms a 3/4 wrap-around porch, exaggerated eaves with exposed rafter on the side elevations of the house, wooden shingle exterior siding, square half columns atop filled porch railing clad with shingles, 1 over 1 wide horizontal wood-sash windows, a period paneled and lighted wood Craftsman entry door, and a rail staircase terminating in square newel posts at the ground level. The front yard is landscaped with large, mature trees, shrubs, planting beds, and a lawn. In 1872 the parcel was owned by John Perry (City of Grass Valley Historical Files).

# **\*P3b. Resource Attributes:** HP-2, single-family property.

\*P4. Resources Present: Imes Building □ Structure □ Object □ Site □ District Imes Element of District



**P5b. Description of Photo:** View looking west at the residence.

**\*P6.** Date Constructed/Age and Sources: ■ Historic Circa 1910; City of Grass Valley Historical Files; Sanborn Fire Insurance Maps, Grass Valley, CA.

**\*P7. Owner and Address:** Jose L. Martinez et al., 326 Mill Street, Grass Valley, CA 95945.

**\*P8. Recorded by:** Dana E. Supernowicz, Architectural Historian, Historic Resource Associates, 2001 Sheffield Drive, El Dorado Hills, CA 95762.

**\*P9. Date Recorded:** June 20, 2009

\*P10. Type of Survey: ■ Architectural

**Describe:** Historical Resources Inventory, Grass Valley 1872 Townsite.

**\*P11. Report Citation:** City of Grass Valley Historical Resources Inventory, Grass Valley, Nevada County, California. Prepared for the City of Grass Valley, 125 East Main Street, Grass Valley, CA 95945. Prepared by Historic Resource Associates, 2001 Sheffield Drive, El Dorado Hills, CA 95762.

State of California — The Resources Agend DEPARTMENT OF PARKS AND RECREATIO <b>PRIMARY RECORD</b>	Ň	Primary # HRI # Trinomial NRHP Status Code	
	Other Listings Review Code	Reviewer	Date

# **Page** 1 **of** 2

\*Resource Name or #: 326 Mill Street



Close-up view of the front facade of the residence.

State of California — The Resources Agency DEPARTMENT OF PARKS AND RECREATION PRIMARY RECORD	Primary # HRI # Trinomial NRHP Status Code			
Other Listings Review Code	Reviewer Date Historic Rating: 2			
Page 1 of 1	*Resource Name or #: 326 Pleasant Street			
<ul> <li>P1. Other Identifier: West Grass Valley/APN 08-361-09</li> <li>*P2. Location: □ Not for Publication ■ Unrestricted</li> <li>*b. USGS 7.5' Quad: Grass Valley, CA Date</li> <li>c. Address: 326 Pleasant Street City: Grass V</li> <li>d. UTM: (Give more than one for large and/or linear resources) N</li> <li>e. Other Locational Data: The subject property is located on the</li> <li>*P3a. Description:</li> </ul>	/A Zone: N/A			
The property consists of a single-story, wood-frame, vernacular Late-Victorian residence. Character defining features of the residence include a moderately sloping gable roof clad with asphalt shingles, a wrap-around porch (two-sided) with replaced balustrades, horizontal v-groove wood exterior siding, 1 over 1 light replaced sash windows, a replaced front entry door, a shed-roof addition on the left rear, and a lattice foundation skirt. The front yard is landscaped with a lawn, front concrete walkway, white picket fence, and front arbor.				
<ul> <li>*P3b. Resource Attributes: HP-2, single-family property.</li> <li>*P4. Resources Present: ⊠ Building □ Structure □ Object</li> </ul>	et  ☐ Site  ☐ District  ⊠ Element of District			
P5. Photograph or Drawing (Photograph required for buildings structures, and objects.)	<ul> <li>P5b. Description of Photo: View looking west at the residence.</li> <li>*P6. Date Constructed/Age and Sources: Historic Circa 1890; Sanborn Fire Insurance Maps, Grass Valley, CA.</li> <li>*P7. Owner and Address: Thomas J. Gast et al., 17070 Banner Quaker Hill Road, Nevada City, CA 95959.</li> <li>*P8. Recorded by: Dana E. Supernowicz, Architectural Historian, Historic Resource Associates, 2001 Sheffield Drive, El Dorado Hills, CA 95762.</li> <li>*P9. Date Recorded: April 28, 2009</li> <li>*P10. Type of Survey: Architectural Describe: Historical Resources Inventory, Grass Valley Historical Resources Inventory, Grass Valley Historia.</li> <li>*P11. Report Citation: City of Grass Valley Historical Resources Inventory, Grass Valley, 125 East Main Street, Grass Valley, CA 95945. Prepared by Historic Resource Associates, 2001 Sheffield Drive, El Dorado Hills, CA 95762.</li> </ul>			

State of California — The Resources Agency DEPARTMENT OF PARKS AND RECREATION	Primary # HRI #
PRIMARY RECORD	Trinomial NRHP Status Code
Other Listing Review Cod	
Page 1 of 1	*Resource Name or #: 328 Marshall Street
<ul> <li>P1. Other Identifier: South Grass Valley/APN 08-510-05</li> <li>*P2. Location: □ Not for Publication ■ Unrestricted</li> <li>*b. USGS 7.5' Quad: Grass Valley, CA</li> <li>c. Address: 328 Marshall Street City:</li> <li>d. UTM: (Give more than one for large and/or linear resou</li> <li>e. Other Locational Data: The subject property is locat</li> <li>*P3a. Description:</li> </ul>	*a.County: NevadaDate: revised 1973Grass ValleyZip: 95945rces) N/AZone: N/A
defining features of the home include a moderately slo shaped shingles in the gable end together with a 1 ove columns lacking balustrades supporting the porch, two	Late Victorian style residence that fronts Marshall Street. Character oping gable roof clad with asphalt shingles, fish-scale and diamond- er 1 light sash window, a full front hip roof porch, turned Victorian pairs of 2 over 2 light period wood-sash windows flanking an angled house is sided with horizontal shiplap wood siding. The house sits on a hite vinyl picket fence.
*P3b.       Resource Attributes: HP-2, single-family property.         *P4.       Resources Present: ⊠ Building □ Structure □	I Object
P5. Photograph or Drawing (Photograph required for the structures, and objects.)	<ul> <li>P5b. Description of Photo: View looking west at the residence.</li> <li>*P6. Date Constructed/Age and Sources: ■ Historic Circa 1890; Sanborn Fire Insurance Maps, Grass Valley, CA.</li> <li>*P7. Owner and Address: Justin W. and Tahiri S. Reinholz, 328 Marshall Street, Grass Valley, CA 95945.</li> <li>*P8. Recorded by: Dana E. Supernowicz, Architectural Historian, Historic Resource Associates, 2001 Sheffield Drive, El Dorado Hills, CA 95762.</li> <li>*P9. Date Recorded: October 10, 2009</li> <li>*P10. Type of Survey: ■ Architectural Describe: Historical Resources Inventory, Grass Valley 1872 Townsite.</li> <li>*P11. Report Citation: City of Grass Valley Historical Resources Inventory, Grass Valley, 125 East Main Street, Grass Valley, CA 95945. Prepared by Historic Resource Associates, 2001 Sheffield Drive, El Dorado Hills, CA 95762.</li> </ul>
*Attachments: Property Location Map	

State of California — The Resources Agend DEPARTMENT OF PARKS AND RECREATION PRIMARY RECORD		Primary # HRI # Trinomial NRHP Status Code		
	Other Listings Review Code	Reviewer	Date	Historic Rating: 1
Page 1 of 1		*Resource Na	ame or #: 328	South Church Street

P1. Other Identifier: West Grass Valley/APN 08-403-05/W. C. Jones Memorial Hospital/Swan Levine House \*P2. Location: 
Not for Publication 
Unrestricted \*a. County: Nevada and (P2b and P2c or P2d. Attach a Location Map as necessary.) \*b. USGS 7.5' Quad: Grass Valley Date: 1998 T 16N; R 8E; SE ¼ of SE ¼ of Sec 27; M.D. B.M. **City:** Grass Valley

c. Address: 328 South Church Street

mN (G.P.S.) **d. UTM:** Zone: 10; mE/

e. Other Locational Data: (e.g., parcel #, directions to resource, elevation, etc., as appropriate) Elevation:

### \*P3a. Description:

Two and a half-story Queen Anne style residence characterized by a complex roof with hip, offset tower, third-story bay window, two oppposing second-story bay windows, one with an octagonal roof, cross-gable in the rear, three fireplaces, and a partial wraparound front porch. The polygonal tower displays interrupted style of shingle belt above and below indicative of the Queen Anne style. Exposed corbels below the upper roof eave and below a series of plain rectangular friezes, Window fenestration is authentic however the windows have been replaced with vinyl and trim replaced. Porch supports have been replaced with sympathetic material. Front door has also been replaced. Addition of outside staircase to second-story. Chimneys are original. Bay window on left corner of second-story. Gabled front dormer with a 1 over 1 light window. Horizontal wood shiplap exterior siding. Addition to rear of building. Property also retains historic carriage house. Known today as the Swan Levine House, the building was constructed by Fahey family, owners of the Allison Ranch Mine in 1867. It was converted to the first Nevada County hospital in 1906 by Dr. John Jones and his brother Dr. Carl Jones. The hospital closed in 1968 and was returned to residential use. The house now functions as a residence and Bed and Breakfast business.

# \*P3b. Resource Attributes: Single Family Property (HP2)

\*P4. Resources Present: ⊠Building □Structure □Object □Site □District □Element of District □Other (Isolates, etc.)



P5b. Description of Photo: Front façade from sidewalk January 19, 2009 \*P6. Date Constructed/Age and Sources: ⊠Historic □Prehistoric □Both 1867, with rear addition in 1930s and window replacement in circa 2000. Sanborn Fire Insurance Maps, Grass Valley, CA 1891, 1898 and 1912. \*P7. Owner and Address: Howard S. and Margaret W. Levine, 328 South Church Street, Grass Valley, CA 95945. \*P8. Recorded by: Gwynn Waldsmith, PO Box 2115, Nevada City, CA 95959 \*P9. Date Recorded: 1/24/2009 \*P10. Survey Type: Graduate program assignment for HIPR706, Savannah College of Art & Design, Winter 2009. \*P11. Report Citation: Historic Resource Survey Project for Historic Preservation program through Savannah College of Art & Design, 2009.

Zip: 95945

\*Attachments: DNONE DLocation Map DSketch Map DContinuation Sheet Building, Structure, and Object Record □Archaeological Record □District Record □Linear Feature Record □Milling Station Record □Rock Art Record □Artifact Record □Photograph Record □ Other (List):

State of California — The Resources Agency DEPARTMENT OF PARKS AND RECREATION		Primary # HRI #			
PRIMARY RECORD		Trinomial NRHP Status Code			
	r Listings ew Code	Reviewer	Date	Historic Rating: 2	
Page 1 of 1		*Resc	ource Name	or #: 329 South Church Street	
P1. Other Identifier: West Grass Valley/APN 08-452-0	01				
*P2. Location:  Not for Publication  Unrestri	cted	*a. County: Neva	da		
and (P2b and P2c or P2d. Attach a Location Map as ne	ecessary.)				
*b. USGS 7.5' Quad: Grass Valley Quadrangle	Date: 1998	8 <b>T</b> 16N; <b>R</b> 8E; SE 1/4	of SE ¼ of S	ec 27; M.D. <b>B.M.</b>	
c. Address: 329 South Church Street		City: Grass Valle	ey	<b>Zip:</b> 95945	
d. UTM: Zone: 10 ; mE/ mN	N (G.P.S.)				
e. Other Locational Data:		Elevation:			

\*P3a. Description:

One-story front-gable, Late Victorian, wood-frame residence. Hipped lower porch roof. Front-gable displays fishscale wood shingles and double hung window. Exterior is vinyl siding. Composition roof. All window openings have been altered and windows replaced with vinyl additions. Front entry has been completed altered including door, porch, porch supports and roof. Residence bordered on both sides by historic residences.

\*P3b. Resource Attributes: Single Family Property (HP-2)

\*P4. Resources Present: Building Dstructure Dobject Dsite District Delement of District Dother (Isolates, etc.)



P5b. Description of Photo: Front façade view from sidewalk. January 24, 2009 \*P6. Date Constructed/Age and Sources: ⊠Historic □Prehistoric □Both circa 1900 \*P7. Owner and Address: Donald E. Swartz, 329 South Church Street, Grass Valley, CA 95945. \*P8. Recorded by: Gwynn Waldsmith, PO Box 2115 Nevada City, CA 95959 \*P9. Date Recorded: 1/24/2009 \*P10. Survey Type: Graduate program assignment for HIPR706, Savannah College of Art & Design, Winter 2009. \*P11. Report Citation: Historic Resource Survey Project for Historic Preservation program through Savannah College of Art & Design, 2009.

\*Attachments: DNONE DLocation Map DSketch Map DContinuation Sheet Building, Structure, and Object Record DArchaeological Record DDistrict Record DLinear Feature Record DMilling Station Record DRock Art Record DArtifact Record DPhotograph Record DOther (List):

DEPAR	of California — The Resources Ager RTMENT OF PARKS AND RECREATIN MARY RECORD	•	HRI # Trinomial	•••••		
		Other Listings Review Code	Reviewe	r	Date	Historic Rating: 2
Page 1	<b>of</b> 2		*Resc	ource Name o	r #: 330 Mil	l Street
P1.	Other Identifier: West Grass Valley/A	PN 08-452-02				
* <b>P2</b> .	Location: D Not for Publication	Unrestricted	*a.	County: Nev	ada	
*b.	USGS 7.5' Quad: Grass Valley, CA					
c.	Address: 330 Mill Street	City: Grass	Valley	Zip: 95945		
d.	UTM: (Give more than one for large and	J/or linear resources)	N/A	Z	one: N/A	
е.	Other Locational Data: The subject p	property is located on	the west side	of Mill Street.		
*P3a.	Description:					
	property consists of a 2-story, wood- ude its front-gable orientation facing N		•			5

eaves, molding with a plain frieze, fish-scale shingles filling the top gable with a pair of windows and a single window on the second floor (presumably storm windows over the original), below which is a wrap-around 3/4 porch with turned Victorian style wood columns, replaced square balustrades, another pair of similar windows flanking the lighted and paneled period front entry door with a wooden screen, a top light above the main entry door, and a second side entry door also having a top light. The front yard is landscaped with a picket fence, large, mature trees, hedges, and planting beds. In 1872 the parcel was owned by Joel Kinsman (Lot 8, Block 45) and Edmund Hocking (Lot 9, Block 45). The 1895 Sanborn Fire Insurance Map illustrates a dwelling on Lot 8 and a house on Lot 9 (City of Grass Valley Historical Files).

\*P3b. Resource Attributes: HP-2, single-family property. \*P4.

**Resources Present:** I Building I Structure I Object □ Site

District I Element of District



P5b. Description of Photo: View looking west at the residence.

\*P6. Date Constructed/Age and Sources: ■ Historic Circa 1875-1880; City of Grass Valley Historical Files; Sanborn Fire Insurance Maps, Grass Valley, CA.

\*P7. Owner and Address: Doris Smith, 330 Mill Street, Grass Valley, CA 95945.

\*P8. Recorded by: Dana E. Supernowicz, Architectural Historian, Historic Resource Associates, 2001 Sheffield Drive, El Dorado Hills, CA 95762.

\*P9. Date Recorded: June 20, 2009

\*P10. Type of Survey: ■ Architectural

Describe: Historical Resources Inventory, Grass Valley 1872 Townsite.

\*P11. Report Citation: City of Grass Valley Historical Resources Inventory, Grass Valley, Nevada County, California. Prepared for the City of Grass Valley, 125 East Main Street, Grass Valley, CA 95945. Prepared by Historic Resource Associates, 2001 Sheffield Drive, El Dorado Hills, CA 95762.

State of California — The Resources Agen DEPARTMENT OF PARKS AND RECREATION PRIMARY RECORD	-	Primary # HRI # Trinomial NRHP Status Code		
	Other Listings Review Code	Reviewer	Date	Historic Rating: 2

\*Resource Name or #: 330 Mill Street

**Page** 2 **of** 2



Close-up view of the residence looking southwest. Note the asymmetric window pattern in the second-story.

State of California — The Resources Agency DEPARTMENT OF PARKS AND RECREATION <b>PRIMARY RECORD</b>	Primary # HRI # Trinomial NRHP Status Code		
Other Listings Review Code	Reviewer Date Historic Rating: 2		
Page 1 of 1         P1.       Other Identifier:       West Grass Valley/APN 08-361-10	*Resource Name or #: 330 Pleasant Street		
<ul> <li>*P2. Location: □ Not for Publication ■ Unrestricted</li> <li>*b. USGS 7.5' Quad: Grass Valley, CA</li> <li>Address: 330 Pleasant Street</li> <li>City: Grass V</li> <li>d. UTM: (Give more than one for large and/or linear resources) N.</li> <li>e. Other Locational Data: The subject property is located at the</li> <li>*P3a. Description:</li> </ul>	/A Zone: N/A		
The property consists of a single-story, wood-frame, vernacular the residence include its simple rectangular massing, a moderat full front replaced porch (slightly lower than the original porc horizontal shiplap exterior siding. The front yard is landscaped	ely sloping gable roof clad with asphalt shingles, closed eaves, h), replacement sash windows flanking a front entry door, and		
<ul> <li>*P3b. Resource Attributes: HP-2, single-family property.</li> <li>*P4. Resources Present: ⊠ Building □ Structure □ Object</li> </ul>	et  ☐ Site  ☐ District  ⊠ Element of District		
P5. Photograph or Drawing (Photograph required for buildings structures, and objects.)	<ul> <li>P5b. Description of Photo: View looking west at the residence.</li> <li>*P6. Date Constructed/Age and Sources: Historic Circa 1890; Sanborn Fire Insurance Maps, Grass Valley, CA.</li> <li>*P7. Owner and Address: Todd and Cindy Berardi, 330 Pleasant Street, Grass Valley, CA 95945.</li> <li>*P8. Recorded by: Dana E. Supernowicz, Architectural Historian, Historic Resource Associates, 2001 Sheffield Drive, El Dorado Hills, CA 95762.</li> <li>*P9. Date Recorded: April 28, 2009</li> <li>*P10. Type of Survey: Architectural Describe: Historical Resources Inventory, Grass Valley 1872 Townsite.</li> <li>*P11. Report Citation: City of Grass Valley Historical Resources Inventory, Grass Valley, 125 East Main Street, Grass Valley, CA 95945. Prepared by Historic Resource Associates, 2001 Sheffield Drive, El Dorado Hills, CA 95762.</li> </ul>		

State of California — The Resources Agency DEPARTMENT OF PARKS AND RECREATION PRIMARY RECORD	Primary # HRI # Trinomial		
	NRHP Status Code		
Other Listings Review Code	Reviewer Date Historic Rating: 2		
Page 1 of 1	*Resource Name or #: 331 Columbia Street		
<ul> <li>P1. Other Identifier: West Grass Valley/APN 08-310-51</li> <li>*P2. Location: □ Not for Publication ■ Unrestricted</li> <li>*b. USGS 7.5' Quad: Grass Valley, CA Dat</li> <li>c. Address: 331 Columbia Street City: Grass V</li> <li>d. UTM: (Give more than one for large and/or linear resources) N/</li> <li>e. Other Locational Data: The subject property is located on th</li> <li>*P3a. Description:</li> </ul>	/A Zone: N/A		
The property consists of a wood shingle residence and carriag from the street. The carriage house has a hip roof, a 2 over 2 wo			
<ul> <li>*P3b. Resource Attributes: HP-2, single-family property.</li> <li>*P4. Resources Present: ⊠ Building □ Structure □ Object</li> </ul>			
P5. Photograph or Drawing (Photograph required for building structures, and objects.)	<ul> <li>P5b. Description of Photo: View looking east at the carriage house/garage.</li> <li>*P6. Date Constructed/Age and Sources: ■ Historic Circa 1900; Sanborn Fire Insurance Maps, Grass Valley, CA.</li> <li>*P7. Owner and Address: Wendell C. Smith Family Holdings, LLC, 10708 Morning Star Lane, Nevada City, CA 95959.</li> <li>*P8. Recorded by: Dana E. Supernowicz, Architectural Historian, Historic Resource Associates, 2001 Sheffield Drive, El Dorado Hills, CA 95762.</li> <li>*P9. Date Recorded: April 28, 2009</li> <li>*P10. Type of Survey: ■ Architectural Describe: Historical Resources Inventory, Grass Valley 1872 Townsite.</li> <li>*P11. Report Citation: City of Grass Valley Historical</li> </ul>		

DEPAR	of California — The Resources Agency RTMENT OF PARKS AND RECREATION MARY RECORD	HRI # Trinomial	ode	
	Other Listings Review Code	Reviewer	Date	_ Historic Rating: 2
Page 1	of 1	*Resource	Name or #: 334 Colum	nbia Avenue
P1. *P2. *b. c. d. e. *P3a.		ate: revised 1973 Valley Zip V/A	nty: Nevada o: 95945 Zone: N/A ia and Temby Streets.	
resid fish- colut front	property consists of a single-story, wood-frame, Queen A lence include its asymmetric fenestration, moderately slop scale wood shingles, corner brackets, and 1 over 1 light s mns and filled railing clad with horizontal boards, a tall for t porch railing. A set of replaced wooden entry stairs p scaped with a low concrete curb, front lawn, concrete walk	ing gable and hip r sash windows, a Cr pundation enclosed rovides access to	oof, offset bay windo aftsman style 1/2 po with a horizontal bo the porch and front	w with a plain frieze and rch supported by tapered ard skirt that matches the

# **\*P3b. Resource Attributes:** HP-2, single-family property

\*P4. Resources Present: I Building I Structure I Object I Site

P5. Photograph or Drawing (Photograph required for buildings, structures, and objects.)

**P5b. Description of Photo:** View looking west at the residence.

I Element of District

\*P6. Date Constructed/Age and Sources: ■ Historic Circa 1900; Grass Valley City Records Historical Files; Sanborn Fire Insurance Maps, Grass Valley, CA.

**\*P7. Owner and Address:** John D. and Judy W. Ellis, POB 415, Nevada City, CA 95959.

**\*P8. Recorded by:** Dana E. Supernowicz, Architectural Historian, Historic Resource Associates, 2001 Sheffield Drive, El Dorado Hills, CA 95762.

\*P9. Date Recorded: December 2009

District

\*P10. Type of Survey: ■ Architectural

**Describe:** Historical Resources Inventory, Grass Valley 1872 Townsite.

**\*P11. Report Citation:** City of Grass Valley Historical Resources Inventory, Grass Valley, Nevada County, California. Prepared for the City of Grass Valley, 125 East Main Street, Grass Valley, CA 95945. Prepared by Historic Resource Associates, 2001 Sheffield Drive, El Dorado Hills, CA 95762.

State of California — The Resources Agency DEPARTMENT OF PARKS AND RECREATION <b>PRIMARY RECORD</b>		•	Primary # HRI # Trinomial NRHP Status Code			
		Other Listings Review Code	_ Reviewer	Date	Historic Rating: 2	
Page 1 of 1   *Resource Name		*Resource Name or #	: 334 Marshall Street			
P1. *P2. c. d. e. *P3a.	Other Identifier: South Grass Valley/ Location: Dot for Publication USGS 7.5' Quad: Grass Valley, CA Address: 334 Marshall Street UTM: (Give more than one for large and Other Locational Data: The subject p Description:	Unrestricted Da City: Grass d/or linear resources) N	V/A	<b>Zip:</b> 95945 <b>Zone:</b> N/A		
Char	property consists of a single-story, racter defining features of the home i	nclude a moderately	sloping gat	ole roof clad with aspha	lt shingles, a extended roof	

Character defining features of the home include a moderately sloping gable roof clad with asphalt shingles, a extended roof full front porch also clad with asphalt shingles, replaced square columns and balustrades, Craftsman style triple wood-sash windows, and horizontal wood siding. The house sits on a downslope lot and the front yard is landscaped with shrubs, groundcover, and a mature conifer.

**\*P3b. Resource Attributes:** HP-2, single-family property.

\*P4. Resources Present: 🗵 Building 🗆 Structure 🗖 Object 🗖 Site 🗖 District 🖾 Element of District



**P5b. Description of Photo:** View looking west at the residence.

**\*P6.** Date Constructed/Age and Sources: ■ Historic Circa 1910; Sanborn Fire Insurance Maps, Grass Valley, CA.

**\*P7. Owner and Address:** Shannon B. Vieth, 334 Marshall Street, Grass Valley, CA 95945.

**\*P8. Recorded by:** Dana E. Supernowicz, Architectural Historian, Historic Resource Associates, 2001 Sheffield Drive, El Dorado Hills, CA 95762.

\*P9. Date Recorded: October 10, 2009

\*P10. Type of Survey: ■ Architectural

**Describe:** Historical Resources Inventory, Grass Valley 1872 Townsite.

**\*P11. Report Citation:** City of Grass Valley Historical Resources Inventory, Grass Valley, Nevada County, California. Prepared for the City of Grass Valley, 125 East Main Street, Grass Valley, CA 95945. Prepared by Historic Resource Associates, 2001 Sheffield Drive, El Dorado Hills, CA 95762.

State of California — The Resources Agency DEPARTMENT OF PARKS AND RECREATION PRIMARY RECORD	Primary # HRI # Trinomial NRHP Status Code
Other Listings Review Code	Reviewer Date Historic Rating: 2
<ul><li>Page 1 of 1</li><li>P1. Other Identifier: West Grass Valley/APN 08-402-04</li></ul>	*Resource Name or #: 334 South School Street
*P2. Location:  Not for Publication Unrestricted	A Zone: N/A
The property consists of a single-story, wood-frame, Late X residence include a moderately sloping front-gable roof, a rect the house and replaced vertical siding on the foundation skirt centrally located front entry doors flanked by pairs of 1 over trees, lawn, and walkway.	angular louvered attic vent, horizontal wood shiplap siding on , a full front porch with turned columns and balustrades, two
<ul> <li>*P3b. Resource Attributes: HP-3, duplex.</li> <li>*P4. Resources Present: ⊠ Building □ Structure □ Object</li> </ul>	t
P5. Photograph or Drawing (Photograph required for building structures, and objects.)	<ul> <li>s, P5b. Description of Photo: View looking west at the residence.</li> <li>*P6. Date Constructed/Age and Sources: ■ Historic Circa 1900; City of Grass Valley Historical Files; Sanborn Fire Insurance Maps, Grass Valley, CA.</li> <li>*P7. Owner and Address: William G. and Karen C. Zoller, Trustees, 329 Park Avenue, Nevada City, CA 95959.</li> <li>*P8. Recorded by: Dana E. Supernowicz, Architectural Historian, Historic Resource Associates, 2001 Sheffield Drive, El Dorado Hills, CA 95762.</li> <li>*P9. Date Recorded: April 28, 2009</li> <li>*P10. Type of Survey: ■ Architectural Describe: Historical Resources Inventory, Grass Valley 1872 Townsite.</li> <li>*P11. Report Citation: City of Grass Valley Historical Resources Inventory, Grass Valley, 125 East Main Street, Grass Valley, CA 95945. Prepared by Historic Resource Associates, 2001 Sheffield Drive, El Dorado Hills, CA 95762.</li> </ul>

State of California — The Resources Agency DEPARTMENT OF PARKS AND RECREATION <b>PRIMARY RECORD</b>			Primary # HRI # Trinomial NRHP Status Code			
		r Listings iew Code	_ Reviewer		Date	Historic Rating: 2
Page 1 of 1			*Reso	ource Name or	<b>* #:</b> 338 Mars	shall Street
P1.	Other Identifier: South Grass Valley/APN 08	8-510-08				
*P2.	Location: I Not for Publication	stricted	*a.	County: Neva	ada	
*b.	USGS 7.5' Quad: Grass Valley, CA	Da	te: revised 19	973		
c.	Address: 338 Marshall Street	City: Grass V	/alley	Zip: 95945		
d.	UTM: (Give more than one for large and/or line	ar resources) N	[/A	Zo	one: N/A	
е.	Other Locational Data: The subject property	y is located on the	he west side o	of Marshall Stree	et.	
*P3a.	Description:					
<b>T</b> 1		<u> </u>				

The property consists of a 1 1/2-story, wood-frame, Queen Anne style residence. Character defining features of the residence include moderately steep front-facing gable roof, a bay window that ties into the three-quarter front porch that includes turned Victorian wood columns with decorative brackets, and replaced metal railing. Other features of the house include a brick chimney atop the roof, a plain frieze below the roof eaves in the gable end, a rectangular attic window, horizontal wood shiplap exterior siding, 1 over 1 wood-sash windows, a Victorian front entry door and screen, and a vertical board wood skirt on the downward sloping side of the building. The house has only minimal frontage from the street and is landscaped with several trees, shrubs, and retaining walls.

**\*P3b. Resource Attributes:** HP-2, single-family property.

\*P4. Resources Present: Imes Building □ Structure □ Object □ Site



**P5b. Description of Photo:** View looking west at the residence.

**\*P6.** Date Constructed/Age and Sources: ■ Historic Circa 1900; Grass Valley City Records Historical Files; Sanborn Fire Insurance Maps, Grass Valley, CA.

**\*P7. Owner and Address:** Charles A. and Simone R. Inwards, 338 Marshall Street, Grass Valley, CA 95945.

**\*P8. Recorded by:** Dana E. Supernowicz, Architectural Historian, Historic Resource Associates, 2001 Sheffield Drive, El Dorado Hills, CA 95762.

**\*P9.** Date Recorded: December 2009

\*P10. Type of Survey: ■ Architectural

**Describe:** Historical Resources Inventory, Grass Valley 1872 Townsite.

**\*P11. Report Citation:** City of Grass Valley Historical Resources Inventory, Grass Valley, Nevada County, California. Prepared for the City of Grass Valley, 125 East Main Street, Grass Valley, CA 95945. Prepared by Historic Resource Associates, 2001 Sheffield Drive, El Dorado Hills, CA 95762.


State of California — The Resources Agen DEPARTMENT OF PARKS AND RECREAT <b>PRIMARY RECORD</b>		Primary # HRI # Trinomial NRHP Status Code		
	Other Listings Review Code	Reviewer	Date	Historic Rating: 2
Page 1 of 1		*Resource Name or #:	340 South Chur	rch Street
P1. Other Identifier: West Grass Valley/APN	08-403-08			
*P2. Location: □ Not for Publication ⊠U and (P2b and P2c or P2d. Attach a Location M		<b>*a. County:</b> Nevada	a	
*b. USGS 7.5' Quad: Grass Valley	<b>Date:</b> 199	8 T 16N; R 8E; SE ¼ of	SE 1/4 of Sec 2	27; M.D. <b>B.M.</b>
c. Address: 340 South Church Street		City: Grass Valley		<b>Zip:</b> 95945
<b>d. UTM:</b> Zone: 10 ; mE/	mN (G.P.S.)			
e. Other Locational Data: (e.g., parcel #,	directions to resource, e	levation, etc., as appropriate)	) Elevation:	

#### \*P3a. Description:

One-story residence with moderate pitch front-gabled roof and lower cross gables. This Gold Rush Vernacular/Folk Victorian style house is identified by it's lack of Victorian detailing, retention of the full front porch that wraps around to the right side of the house, gable style and window fenestration. The porch supports and steps to the front entryway have been replaced and are incompatible with the architectural style. Windows have been replaced and the openings have been altered. Wood clapboard siding. House appears to retain original footprint. Bordered on both sides by historical residences.

#### \*P3b. Resource Attributes: Single Family Property (HP2)

\*P4. Resources Present: Building Structure Object Site District Element of District Other (Isolates, etc.)



P5b. Description of Photo: Front façade from sidewalk. January 19, 2009. \*P6. Date Constructed/Age and ⊠Historic Sources: □Prehistoric □Both 1871. \*P7. Owner and Address: Bruce C. and Tammy J. McChesney, 340 South Church Street, Grass Valley, CA 95945. \*P8. Recorded by: Gwynn Waldsmith, PO Box 2115 Nevada City, CA 95959 \*P9. Date Recorded: 1/24/2009 \*P10. Survey Type: Graduate program assignment for HIPR706, Savannah College of Art & Design, Winter 2009. \*P11. Report Citation: Historic Resource Survey Project for Historic Preservation program through Savannah College of Art & Design, 2009.


\*Attachments: DNONE DLocation Map DSketch Map DContinuation Sheet DBuilding, Structure, and Object Record DArchaeological Record DDistrict Record DLinear Feature Record DMilling Station Record DRock Art Record DArtifact Record DPhotograph Record DOther (List):

DEPAR	f California — The Resources Agen TMENT OF PARKS AND RECREAT <b>IARY RECORD</b>		HRI # Trinomial			
		Other Listings Review Code	Reviewe	r	_ Date	Historic Rating: 2
Page 1 of 1		*Resource Name or #: 341 Pleasant Street				
P1.	Other Identifier: West Grass Valley/A	APN 08-406-01				
*P2.	Location:  Not for Publication	Unrestricted	*a.	County: N	levada	
*b.	USGS 7.5' Quad: Grass Valley, CA	Da	ate: revised 1	973		
с.	Address: 341 Pleasant Street	City: Grass	Valley	<b>Zip:</b> 959	45	
d.	UTM: (Give more than one for large an	d/or linear resources) I	N/A		Zone: N/A	
е.	Other Locational Data: The subject	property is located on	south east cor	ner of Pleasa	nt and Temby S	Streets.
*P3a.	Description:					
The	property consists of a one-story, w	vood-frame Late Vi	ctorian verr	acular style	e residence th	nat fronts Pleasant Street.

The property consists of a one-story, wood-frame Late Victorian vernacular style residence that fronts Pleasant Street. Character defining features of the residence include a moderately sloping gable and hip roof clad with asphalt shingles, shiplap exterior horizontal wood siding, a partial wrap-around porch supported by square wood columns with simple capitals and a replace wood railing and balustrades, a replace window in the front gable attic, pairs and single 1 over 1 light wood-sash windows, a wood screen over the front entry door and above the door a transom window. Atop the left side of the gable and hip roof are dormers that have been added later to the home. The front yard is landscaped with lawns, trees, shrubs, and a white picket fence.

**\*P3b. Resource Attributes:** HP-2, single-family property.

\*P4. Resources Present: I Building I Structure I Object I Site



**P5b.** Description of Photo: View looking east at the residence.

I Element of District

**\*P6.** Date Constructed/Age and Sources: ■ Historic Circa 1885; Sanborn Fire Insurance Maps, Grass Valley.

**\*P7. Owner and Address:** Bradley J. and Ardena Blakely, 341 Pleasant Street, Grass Valley, CA 95945.

**\*P8. Recorded by:** Dana E. Supernowicz, Architectural Historian, Historic Resource Associates, 2001 Sheffield Drive, El Dorado Hills, CA 95762.

\*P9. Date Recorded: December 2009

□ District

\*P10. Type of Survey: ■ Architectural

**Describe:** Historical Resources Inventory, Grass Valley 1872 Townsite.

**\*P11. Report Citation:** City of Grass Valley Historical Resources Inventory, Grass Valley, Nevada County, California. Prepared for the City of Grass Valley, 125 East Main Street, Grass Valley, CA 95945. Prepared by Historic Resource Associates, 2001 Sheffield Drive, El Dorado Hills, CA 95762.

DEPAR	f California — The Resources Agency TMENT OF PARKS AND RECREATION <b>IARY RECORD</b>	HRI # Trinomial	ode	
	Other Listings Review Code	Reviewer	Date	Historic Rating: 2
Page 1	of 1	*Res	ource Name or #:	342 East Main Street
P1. *P2. c. d. e. *P3a.	Other Identifier: South Grass Valley/APN 08-327-11         Location: □ Not for Publication ■ Unrestricted         USGS 7.5' Quad: Grass Valley, CA       Date         Address: 342 East Main Street       City: Grass         UTM: (Give more than one for large and/or linear resources) If       Other Locational Data: The subject property is located on         Description:       Date	ate: revised 1973 Valley Zip N/A		
inclu on th	property consists of a single-story, wood-frame, Craftsm ade a hip roof with hip dormer atop the roof, wood exterio he right front, and a replaced metal sash window on the l p upslope parcel with mature trees and shrubs and a series	or shingle siding, ex eft, both of which f	posed rafter tails, a flank a front entry c	triple Craftsman window

\*P3b. Resource Attributes: HP-2, single-family property.
\*P4. Resources Present: ⊠ Building □ Structure □ Object □ Site □ District ⊠ Element of District



**P5b. Description of Photo:** View looking north at thre residence.

- \*P6. Date Constructed/Age and Sources: Historic
- Circa 1910; Sanborn Fire Insurance Maps, Grass Valley, CA.
- **\*P7. Owner and Address:** Lewis E. Turner II, 10819 Walker Drive, Grass Valley, CA 95945.

**\*P8. Recorded by:** Dana E. Supernowicz, Architectural Historian, Historic Resource Associates, 2001 Sheffield Drive, El Dorado Hills, CA 95762.

**\*P9. Date Recorded:** April 28, 2009

\*P10. Type of Survey: ■ Architectural

**Describe:** Historical Resources Inventory, Grass Valley 1872 Townsite.

**\*P11. Report Citation:** City of Grass Valley Historical Resources Inventory, Grass Valley, Nevada County, California. Prepared for the City of Grass Valley, 125 East Main Street, Grass Valley, CA 95945. Prepared by Historic Resource Associates, 2001 Sheffield Drive, El Dorado Hills, CA 95762.


State of California — The Resources Agency DEPARTMENT OF PARKS AND RECREATION PRIMARY RECORD	Primary # HRI # Trinomial NRHP Status Code
Other Listings Review Code	
Page 1 of 1	*Resource Name or #: 342 North Church Street
<ul> <li>P1. Other Identifier: West Grass Valley/APN 08-260-22</li> <li>*P2. Location: □ Not for Publication ■ Unrestricted</li> <li>*b. USGS 7.5' Quad: Grass Valley, CA</li> <li>c. Address: 342 North Church Street</li> <li>d. UTM: (Give more than one for large and/or linear resource</li> <li>e. Other Locational Data: The subject property is loc Richardson Street.</li> <li>*P3a. Description:</li> </ul>	*a.       County: Nevada         Date: revised 1973       City: Grass Valley         City: Grass Valley       Zip: 95945         ces) N/A       Zone: N/A         cated on the west side of N. Church Street several blocks to the north of
Character defining features of the residence include a me exterior horizontal wood siding, a full-front shed-roof sty	nple rectangular-shaped, Late Victorian vernacular style residence. oderately sloping side gable roof clad with asphalt shingles, shiplap yle porch with replaced columns (square), railing, and balustrades, 1 door, and a new lattice foundation skirt. The front of the house is
*P3b.       Resource Attributes: HP-2, single-family property.         *P4.       Resources Present: ⊠ Building □ Structure □	Object □ Site □ District  I Element of District
<text></text>	<ul> <li>buildings,</li> <li>P5b. Description of Photo: View looking northwest at the residence.</li> <li>*P6. Date Constructed/Age and Sources: Historic Circa 1890; Sanborn Fire Insurance Maps, Grass Valley.</li> <li>*P7. Owner and Address: Elizabeth P. Collins et al., 19728 Dylan Court, Nevada City, CA 95959.</li> <li>*P8. Recorded by: Dana E. Supernowicz, Architectural Historian, Historic Resource Associates, 2001 Sheffield Drive, El Dorado Hills, CA 95762.</li> <li>*P9. Date Recorded: December 2009</li> <li>*P10. Type of Survey: Architectural Describe: Historical Resources Inventory, Grass Valley 1872 Townsite.</li> <li>*P11. Report Citation: City of Grass Valley Historical Resources Inventory, Grass Valley, Nevada County, California. Prepared for the City of Grass Valley, 125 East Main Street, Grass Valley, CA 95945. Prepared by Historic Resource Associates, 2001 Sheffield Drive, El Dorado Hills, CA 95762.</li> </ul>

State of California — The Resources Agency DEPARTMENT OF PARKS AND RECREATION PRIMARY RECORD						
			Trinomial			
			NRHP Sta	atus Code		
		Other Listings Review Code	Reviewei	r	Date	Historic Rating: 2
Page 1 of 2			*Resource Name or #: 349 Mill Street			
P1.	Other Identifier: West Grass Valley/A	APN 08-453-02				
*P2.	Location: D Not for Publication		*a.	County: Nev	vada	
*b.	USGS 7.5' Quad: Grass Valley, CA		ate: revised 1			
c.	Address: 349 Mill Street	City: Grass	s Valley	Zip: 95945		
d.	UTM: (Give more than one for large an	d/or linear resources)	N/A	Z	one: N/A	
е.	Other Locational Data: The subject	property is located on	the east side o	of Mill Street.		
*P3a.	Description:					
The	property consists of a single-story,	wood-frame, Late	victorian s	tyle residence	e. Character	defining features of the

The property consists of a single-story, wood-frame, Late Victorian style residence. Character defining features of the residence include its simple rectangular shape, moderately sloping gable roof and shed roof porch, shed roof extension to the left far side of the residence, horizontal shiplap exterior wood siding, turned Victorian porch columns with brackets flanking each column, turned balustrades that continue down a short set of wooden stairs terminating with two turned wood Victorian newel posts, a period Victorian front entry door and screen, and replacement metal and older 1 over 1 light wood-sash windows. To the left of the house in the large driveway is a carport. The front yard is landscaped with large, mature trees, a lawn, and concrete walkways. In 1872 the parcel was owned by Philip Radcliff, engineer of the Gold Hill Mine (City of Grass Valley Historical Files).

**\*P3b. Resource Attributes:** HP-2, single-family property.

\*P4. Resources Present: Imes Building □ Structure □ Object □ Site



**P5b. Description of Photo:** View looking east at the residence.

I Element of District

**\*P6.** Date Constructed/Age and Sources: ■ Historic Circa 1890; Grass Valley City Records Historical Files; Sanborn Fire Insurance Maps, Grass Valley, CA.

**\*P7. Owner and Address:** Sophie Dupart, 349 Mill Street, Grass Valley, CA 95945.

**\*P8. Recorded by:** Dana E. Supernowicz, Architectural Historian, Historic Resource Associates, 2001 Sheffield Drive, El Dorado Hills, CA 95762.

**\*P9. Date Recorded:** June 20, 2009

□ District

\*P10. Type of Survey: ■ Architectural

**Describe:** Historical Resources Inventory, Grass Valley 1872 Townsite.

**\*P11. Report Citation:** City of Grass Valley Historical Resources Inventory, Grass Valley, Nevada County, California. Prepared for the City of Grass Valley, 125 East Main Street, Grass Valley, CA 95945. Prepared by Historic Resource Associates, 2001 Sheffield Drive, El Dorado Hills, CA 95762.

State of California — The Resources Agency DEPARTMENT OF PARKS AND RECREATION **PRIMARY RECORD** 

DN .	Primary # HRI # Trinomial NRHP Status Code			-
Other Listings Review Code	Reviewer	Date	Historic Ratin	g: 2

N. S. S.				
			ANG	
		NET	1 A	
	Alson to			

View looking east at the residence from Mill Street.



View looking south at the side of the residence and carport from Mill Street.